Cordova Bay Road @ Sayward Hill

Wednesday, September 26, 2018



The data presented here is for information purposes only and should not be considered authoritative for construction, geotechnical, engineering, navigational, legal, or other site-specific uses. The information shared is owned by the Transportation Division of the Engineering Department at the District of Saanich. Accuracy is not guaranteed.

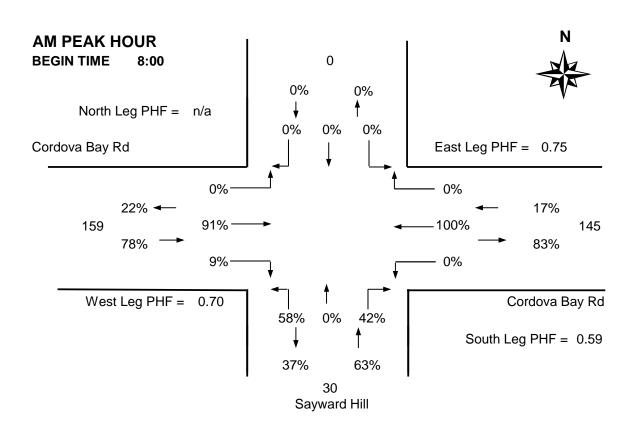
Major Route: Cordova Bay Road Minor Route: Sayward Hill

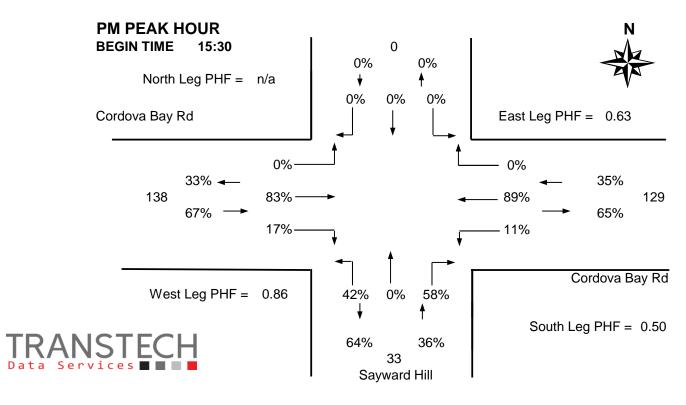
Date: Wednesday, September 26, 2018

Filename: Cordova Bay@Sayward Hill-Sep26-2018.xls

Station #: TIN001707

Intersection Type: 3-leg south approach
East/West Route: Cordova Bay Road
Weather: Clear and dry





Major Route: Cordova Bay Road

Minor Route: Sayward Hill

Date: Wednesday, September 26, 2018

Filename: Cordova Bay@Sayward Hill-Sep26-2018.xls

Comments: Count ID-2018137

Station #: TIN001707

Intersection Type: 3-leg south approach
East/West Route: Cordova Bay Road
Weather: Clear and dry

Vehicle Data

Pk Hr

Factor

n/a

n/a

n/a

n/a

0.63

n/a 0.35

0.50

Time				Sa	yward	Hill	Cordova Bay Rd			Cord	lova Ba	ıy Rd						
Period	From North			From South			From West			From East			15 Min	Hourly		Pedes	strians	3
Starting	Left	Thru	Right	Left	Thru	Right	Left	Thru	Right	Left	Thru	Right	Total	Total	N	S	W	Е
7:30				0		3		16	0	0	5		24	-		3	0	0
7:45				1		0		19	0	0	3		23	-		1	0	0
8:00				2		2		24	1	0	1		30 *	-		3	0	0
8:15				1		2		28	1	0	8		40 *	117		5	0	3
8:30				6		2		39	5	0	8		60 +	153		1	0	0
8:45				2		2		22	4	0	7		37 *	167		0	0	0
9:00				0		4		15	5	0	1		25	162		2	0	0
9:15				1		1		25	1	1	7		36	158		1	0	0
Total	0	0	0	13	0	16	0	188	17	1	40	0	275	-	0	16	0	3
Pk Hr	0	0	0	11	0	8	0	113	11	0	24	0	167 *	-	0	9	0	3
Pk Hr	n/a	n/a	n/a	0.46	n/a	1.00	n/a	0.72	0.55	n/a	0.75	n/a	0.70	* = Pea	ak hou	ır		

FKIII	II/a	II/a	11/a	0.40	II/a	1.00	II/a	0.72	0.55	II/a	0.75	II/a	0.70	= reak noui					
Factor	n/a 0.59						0.70 0.75						+ = Peak 15 minutes						
15:30				1		5		17	4	4	14		45 +	-		4	0	0	
15:45				2		1		21	6	0	6		36 *	-		0	1	0	
16:00				2		0		25	2	1	8		38 *	-		10	0	6	
16:15				0		1		14	4	0	12		31 *	150		2	0	0	
16:30				0		1		10	3	0	7		21	126		1	1	0	
16:45				0		0		24	6	0	7		37	127		0	0	0	
17:00				0		0		18	2	0	9		29	118		1	1	1	
17:15				0		1		21	5	1	13		41	128		0	0	0	
Total	0	0	0	5	0	9	0	150	32	6	76	0	278	-	0	18	3	7	
Pk Hr	0	0	0	5	0	7	0	77	16	5	40	0	150 *	-	0	16	1	6	

0.67

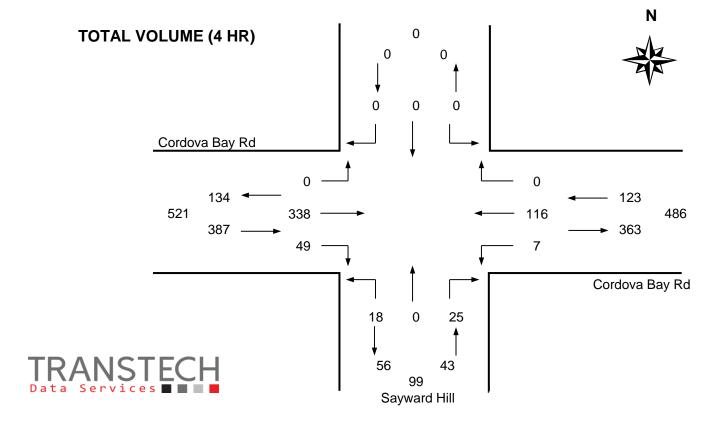
0.31

0.71

0.63

n/a

0.83



n/a 0.77

0.86

Major Route: Cordova Bay Road

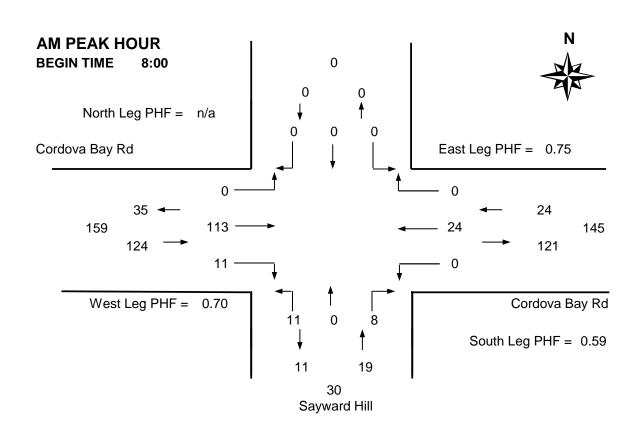
Minor Route: Sayward Hill

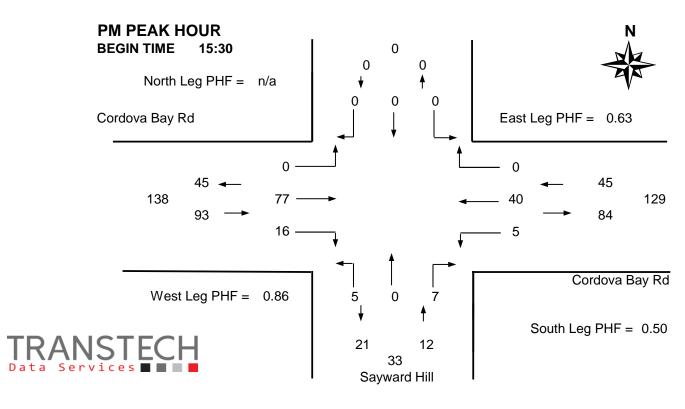
Date: Wednesday, September 26, 2018

Filename: Cordova Bay@Sayward Hill-Sep26-2018.xls

Station #: TIN001707

Intersection Type: 3-leg south approach
East/West Route: Cordova Bay Road
Weather: Clear and dry





Major Route: Cordova Bay Road

Minor Route: Sayward Hill

Wednesday, September 26, 2018 Date:

Cordova Bay@Sayward Hill-Sep26-2018.xls Filename:

Comments: Count ID-2018137

Station #: TIN001707

Intersection Type: 3-leg south approach East/West Route: Cordova Bay Road Weather:

Clear and dry

Bicycle Data

Time				Sa	yward	Hill	Cord	lova Ba	ay Rd	Cord	ova Ba	ıy Rd		
Period	From North			Fr	om Sou	uth	Fr	om We	est	Fi	rom Ea	st	15 Min	Hourly
Starting	Left	Thru	Right	Left	Thru	Right	Left	Thru	Right	Left	Thru	Right	Total	Total
7:30				0		0		0	0	0	0		0	-
7:45				0		0		0	0	0	0		0	-
8:00				0		0		0	0	0	0		0 *	-
8:15				0		0		3	1	0	1		5 +	5
8:30				0		0		0	0	0	1		1 *	6
8:45				0		0		1	0	0	0		1 *	7
9:00				0		0		0	0	0	0		0	7
9:15				0		0		0	0	0	0		0	2
Total	0	0	0	0	0	0	0	4	1	0	2	0	7	-
Pk Hr	0	0	0	0	0	0	0	4	1	0	2	0	7 *	-
15x4	0	0	0	0	0	0	0	12	4	0	4	0	20 +	-

15:30				0		0		0	0	0	0		0 *	-
15:45				0		0		0	0	1	0		1 +	-
16:00				0		0		0	0	0	0		0 *	-
16:15				0		0		0	0	0	0		0 *	1
16:30				0		0		0	0	0	0		0	1
16:45				0		0		0	0	0	0		0	0
17:00				0		0		0	0	0	0		0	0
17:15				1		0		0	0	0	0		1	1
Total	0	0	0	1	0	0	0	0	0	1	0	0	2	-
Pk Hr	0	0	0	0	0	0	0	0	0	1	0	0	1 *	-
15x4	0	0	0	0	0	0	0	0	0	4	0	0	4 +	ı



